American River Flood Control District Central Valley Flood Protection Board Permit Application 5732 Coda Lane

Staff Report

Discussion:

The parcel owner at 5732 Coda Lane in Carmichael California seeks to obtain an encroachment permit to perform a home remodel and install a swimming pool at a parcel within the American River Floodway. The parcel is on the water side of the American River North Levee upstream of Arden Way.

The application includes work to make additions to residential structure and install a swimming pool within the floodway. The structure will remain at the same elevation as it is currently and neither the structure nor the proposed pool will encroach into the waterside setback zone of the levee. The proposed features will not impact the integrity of the levee nor impact operations and maintenance activities of the District.

Recommendation:

The General Manager recommends that the Board of Trustees endorse the permit application.

APPLICATION FOR A CENTRAL VALLEY FLOOD PROTECTION BOARD **ENCROACHMENT PERMIT**

RECEI by Q	VED AUG 21 2019 hyabesh	Sign Af	ed A	pplication No(For Office Use Only)
Addition	n to Bront	of house	. Smaller a	ed under the issued permit. ddition to wimming pool.
Project Location: Township:	Sacromeron	(N)	County, in Section	(E) (W), M. D. B. & M.
Latitude: _ Stream : _		_		Designated Floodway:
APN: 3. Mark Carmich	L. Ludwig Re Name of Applicant / Land Ow el CA	CV OCABLETY ner State	95608 Zip Code	Address (415) 946- 4736 Telephone Number
4.	Name of Applicant's Represent	ative	of	Markludwiga mindspnir E-mail (on Company
City		State	Zip Code	Telephone Number
	of the proposed project fi	om the Local Ma	intaining Agency (LMA)	E-mail
We, the Trustees of		ne of LMA	approve this	s plan, subject to the following condition
☐ Conditions	s listed on back of this form	n □ Co	onditions Attached	☐ No Conditions
Truștee		Date	Trustee	Date
Trustee		Date	Trustee	Date

Date

Trustee

Date

APPLICATION FOR A CENTRAL VALLEY FLOOD PROTECTION BOARD ENCROACHMENT PERMIT

6. Names and addresses of adjacent property owners sharing a common boundary with the land upon which the contents of this application apply. If additional space is required, list names and addresses on back of the application form or an attached sheet.

Name		Address	Zip Code
Jackson Angle	5740	Coda L	n. Carmichael CA95
Marke Laoher	5724	Coda L	n. Carmichael CA 950
		•	
			
7. Has an environmental determination been Act of 1970? ☐ Yes		osed work under Pending	the California Environmental Quality
If yes or pending, give the name and address	of the lead agency	y and State Clear	inghouse Number:
SCH No.			
8. When is the project scheduled for construc	ction? <u>in pr</u>	ogress	
9. Please check exhibits accompanying this	application.		
A. Regional and vicinity maps showin	g the location of the	he proposed worl	к.
B. Drawings showing plan view(s) of t	the proposed work	k to include map	scale.
C. Drawings showing the cross section banks, flood plain,	n dimensions and	l elevations (verti	cal datum?) of levees, berms, stream
D. Drawings showing the profile eleva	itions (vertical dat	um?) of levees, b	perms, flood plain, low flow, etc.
E. A minimum of four photographs de	picting the project	t site.	
		Ru	Ah 8/21/19
Include any additional information:	 ,	Sigi	nature of Applicant Date

ENVIRONMENTAL ASSESSMENT QUESTIONNAIRE FOR APPLICATIONS FOR CENTRAL VALLEY FLOOD PROTECTION BOARD ENCROACHMENT PERMITS

This environmental assessment questionnaire must be completed for all Central Valley Flood Protection Board applications. Please provide an explanation where requested. Incomplete answers may result in delays in processing permit applications. Failure to complete the questionnaire may result in rejection of the application.

1.	Has an environmental assessment or initial study been made or is one being made by a local or State permitting agency in accordance with the California Environmental Quality Act? Yes No If yes, identify the Lead Agency, type of document prepared or which will be prepared, and the State Clearinghouse
	Number:
2.	Will the project require certification, authorization or issuance of a permit by any local, State or federal environmental control agency? ✓ Yes ☐ No
	List all other governmental permits or approvals necessary for this project or use, including U.S. Army Corps of Engineer' 404and Section 10 permits, State Water Quality Certification, Department of Fish and Game 1600 agreement, etc. Attach copies of all applicable permits.
	Sacranento Courty
3.	Give the name and address of the owner of the property on which the project or use is located. Please submit a copy of your current Title Report (Grant Deed), if your proposed project includes a private residence.
4.	Will the project or use require issuance of a variance or conditional use permit by a city or county? Yes No Explain:
5.	Is the project or use currently operating under an existing use permit issued by a local agency? Yes Explain:

ENVIRONMENTAL ASSESSMENT QUESTIONNAIRE FOR APPLICATIONS FOR CENTRAL VALLEY FLOOD PROTECTION BOARD ENCROACHMENT PERMITS

6.	Describe all types of vegetation growing on the project site, including trees, brush, grass, etc.
7.	Describe what type of wildlife or fish may use the project site or adjoining areas for habitat, food source, nesting sites, source of water, etc.
8.	Has the Department of Fish and Game, U.S. Fish and Wildlife Service, or National Marine Fisheries Service been consulted relative to the existence of, or impacts to, threatened or endangered species on or near the project site? Yes No Explain:
9.	Will the project or use significantly change present uses of the project area? Yes Explain:
10.	Will the project result in changes to scenic views or existing recreational opportunities? Yes Explain:
11.	Will the project result in the discharge of silt or other materials into a body of water? Yes No Explain:

ENVIRONMENTAL ASSESSMENT QUESTIONNAIRE FOR APPLICATIONS FOR CENTRAL VALLEY FLOOD PROTECTION BOARD ENCROACHMENT PERMITS

12.	. Will the project involve the application, use, or disposal of hazardous materials? Yes No If yes, list the types of materials, proposed use, and disposal plan. Provide copies of all applicable hazardous material handling plans.
13.	Will construction activities or the completed project generate significant amounts of noise? Yes No Explain:
14.	Will construction activities or the completed project generate significant amounts of dust, ash, smoke, fumes, or odors? Yes No Explain:
	Will the project activities or uses involve the burning of brush, trees, or construction materials, etc? Yes Explain, and identify safety and air pollution control measures:
	Will the project affect existing agricultural uses or result in the loss of existing agricultural lands? [] Yes [] No Explain:

ENVIRONMENTAL ASSESSMENT QUESTIONNAIRE FOR APPLICATIONS | Item 6 | FOR CENTRAL VALLEY FLOOD PROTECTION BOARD ENCROACHMENT PERMITS

17	. Ha	ave any other projects similar to the proposed project been planned or completed in the same general area as the oposed project?
	M	Yes ☐ No
•	Ex	Yes UNO plain and identify any other similar projects: Frepenty next door(Lasher)
18		Il the project have the potential to encourage, facilitate, or allow additional or new growth or development? Yes No plain:
19.	Wil	Il materials be excavated from the floodplain? Yes No If yes, please answer the remaining questions. THE REMAINING QUESTIONS MUST ONLY BE ANSWERED IF THE ANSWER TO QUESTION NO. 19 WAS "YES". IF THE ANSWER TO QUESTION NO. 19 WAS "NO", YOU DO NOT NEED TO COMPLETE THE REMAINING QUESTIONS.
	Α	What is the volume of material to be excavated?
	,	Annually Total
	В.	
	C.	Will the project site include processing and stockpiling of material on site? ☐ Yes ☐ No Explain:
	D.	What method and equipment will be used to excavate material?

ENVIRONMENTAL ASSESSMENT QUESTIONNAIRE FOR APPLICATIONS | tem 6 | FOR CENTRAL VALLEY FLOOD PROTECTION BOARD ENCROACHMENT PERMITS

E.	What is the water source for the project?
F.	How will waste materials wash water, debris, and sediment be disposed of?
G.	What is the proposed end land use for the project site?
Н.	Has a reclamation plan been prepared for this site in accordance with the Surface Mining and Reclamation Act of 1975?
	☐ Yes ☐ No If yes, please attach a copy.

RECORDING REQUESTED BY: Stewart Title of Sacramento

AND WHEN RECORDED MAIL TO:

Mr. and Mrs. Mark L. Ludwig 5732 Coda Lane Carmichael, CA 95608 CERTIFIED TO BE A TRUE COPY
RECORDED 8-1-8
BOOK 20/8080/ PAGE 582
SERIES No. STEWART TITLE OF SACRAMENTO
BY ______

	THIS	SPACE FOR RECORDER'S USE ONLY:
Title Order No.: AP#: 283-0280-035	GRANT DEED	Escrow No.: SO-01032895-LR

THE UNDERSIGNED GRANTOR(S) DECLARE(S)

DOCUMENTARY TRANSFER TAX is \$2,035.00

Exempt from fee per GC 27388.1 (a) (2); recorded concurrently "in connection with" a transfer subject to the imposition of documentary transfer tax.

[X] computed on full value of property conveyed, or[] computed on full value less value of liens or encumbrances remaining at time of sale.[X] Unincorporated area [] City of AND

FOR A VALUABLE CONSIDERATION, receipt of which is hereby acknowledged,

Steven C. Gabaeff, Trustee, or his successors in trust, under the Steven C. Gabaeff Living Trust, dated June 2, 2016

hereby GRANT(s) to:

Mark Lawrence Ludwig and Debby Rogers Ludwig aka Deborah Rogers Ludwig, Trustees of the Mark Lawrence Ludwig Revocable Trust, originally dated October 30, 1998, amended April 12, 2010

the real property in the County of Sacramento, State of California, described as:

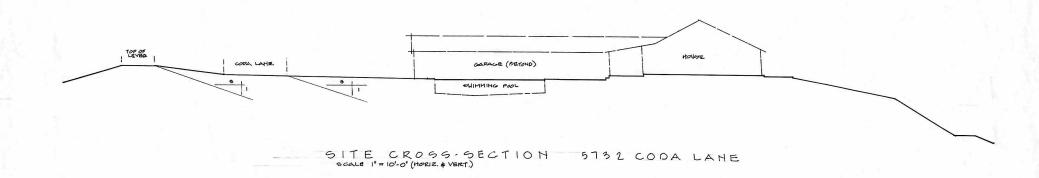
LEGAL DESCRIPTION ATTACHED HERETO AS EXHIBIT "A" AND MADE A PART HEREOF

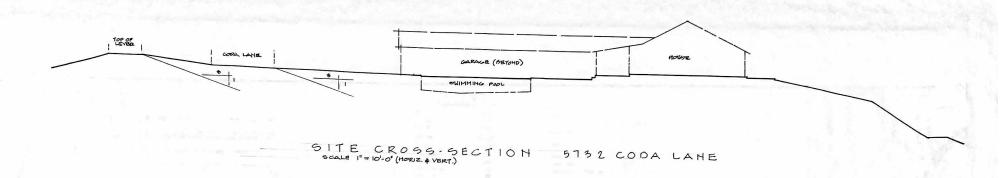
Also Known as: 5732 Coda Lane, Carmichael, CA 95608

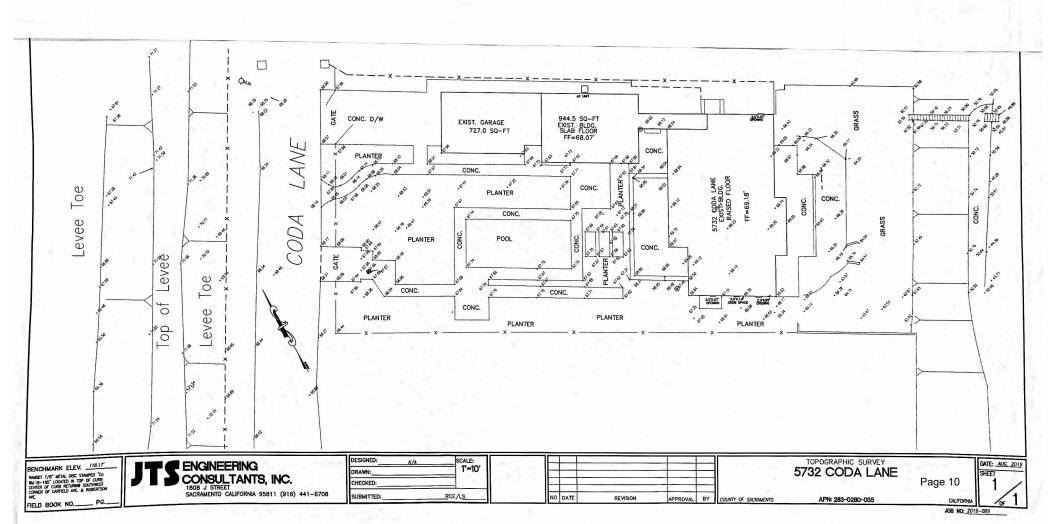
DATED: July 26, 2018

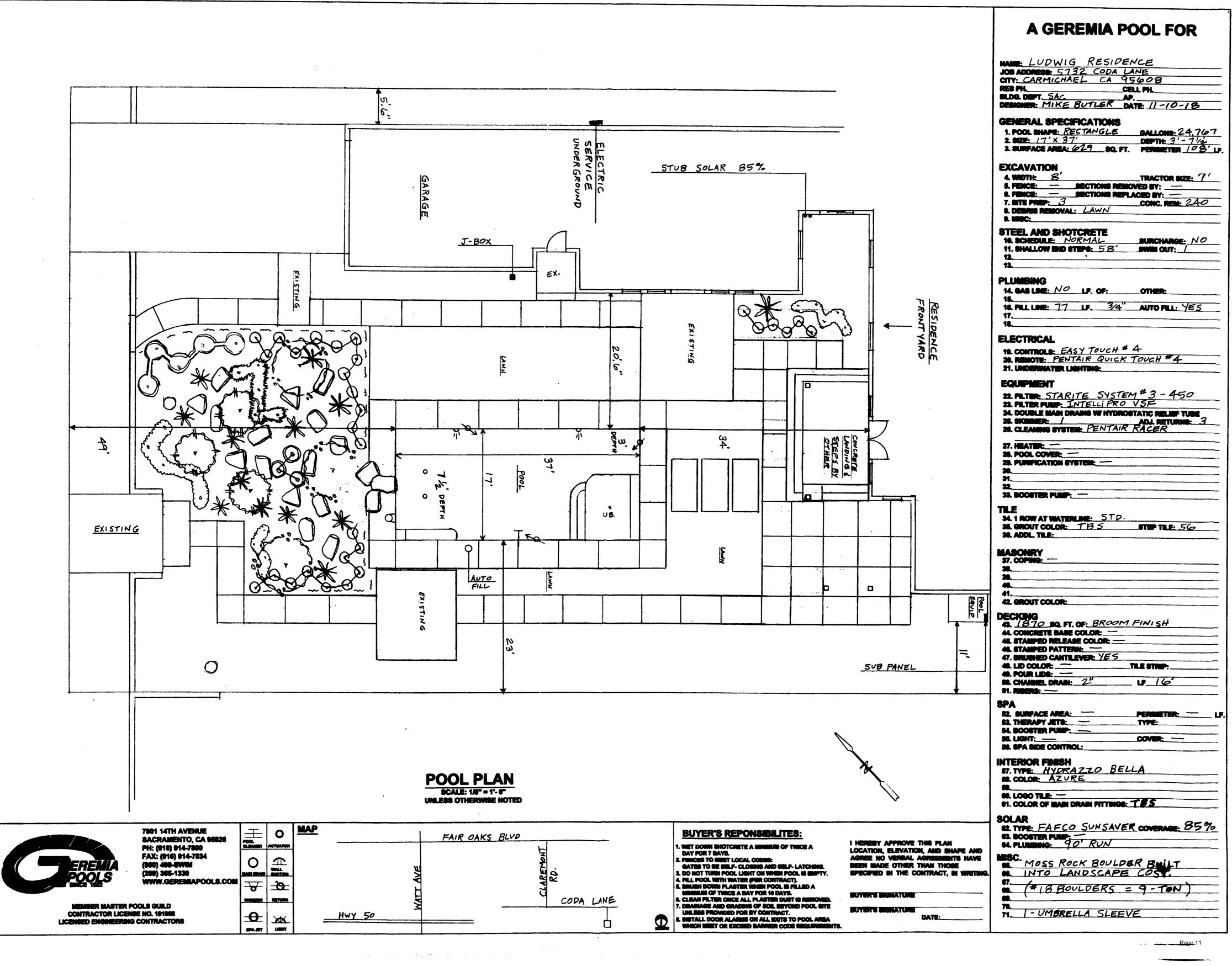
Signature Page attached hereto and made a part hereof

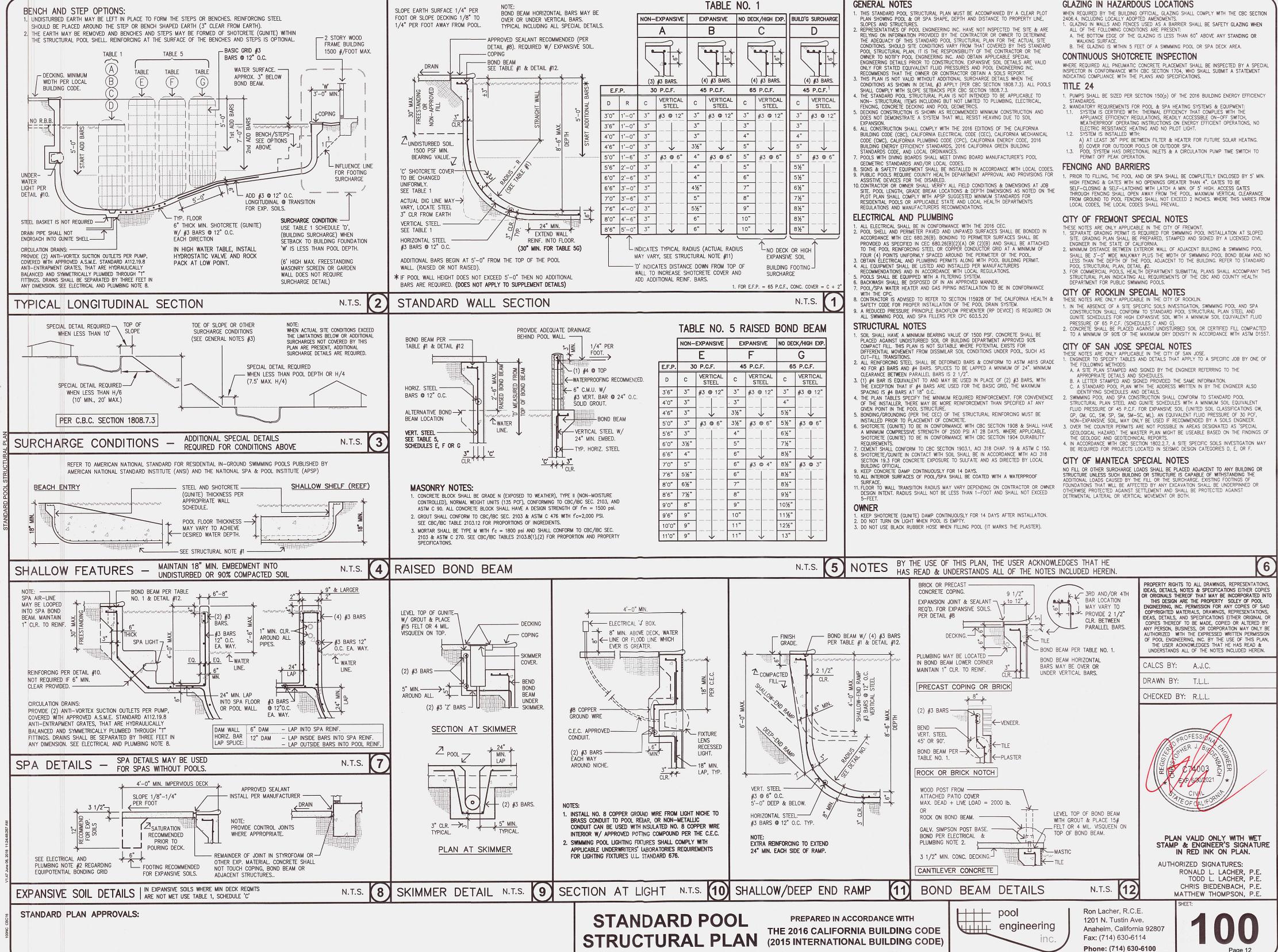
MAIL TAX STATEMENTS TO PARTY SHOWN ABOVE:











COPYRIGHT 2018, POOL ENGINEERING INC