American River Flood Control District Central Valley Flood Protection Board Permit Application 1870 Claremont Road

Staff Report

Discussion:

The parcel owner at 1870 Claremont Road in Carmichael California seeks to obtain an encroachment permit to construct a home remodel and expansion. The parcel is located on the waterside of the District levee and is within the American River designated floodway. The elevation of the project footprint is above the base flood elevation for the floodway and will not be inundated by the U.S. Army Corps of Engineers project design release of 160,000 cubic feet per second.

The structures to be modified are outside the levee toe area and the proposed work will not have an impact on the District levee.

Recommendation:

The General Manager recommends that the Board of Trustees endorse the permit application.

DEPARTMENT OF WATER RESOURCES CENTRAL VALLEY FLOOD PROTECTION BOARD

APPLICATION FOR A CENTRAL VALLEY FLOOD PROTECTION BOARD ENCROACHMENT PERMIT

				Α	application No
					(For Office Use Only)
1. [Description of	of proposed work bei	na specific to include	all items that will be cover	ed under the issued permit.
	·	• •	•		sting home footprint. The remodel
					d construction of a new wooden
					patio, wooden stairs, and a three-
foot	iron fence.				
0	Destant				
2.	Project Location:	Sutter		County, in Section	28
	Loodion.	Oution	(N)	County, in occion	(E)
	Township:	09 N	(S), Range:	06 E	(W), M. D. B. & M.
	Latitude:	38.5983	Longitude:	-121.3318	. Decimated
	Stream :	American River	, Levee :	Right Bank	Designated Floodway:
	ou oum.	7 HITOTICALITY (VOI	, 20,00 .	right bank	
	APN:	283-0260-017			
3.	Casey Ke	lly		of 1870 Claremont F	Road
		Name of Applicant /	Land Owner		Address
Carr	nichael	CA		95864	916-414-1502
-	City		State	Zip Code	Telephone Number
					ckelly@follettusa.com
					E-mail
4.	Ric Reinh	ardt Name of Applicant's R) and a set of the set	of MBK Engineers	Company
		name of Applicant's R	tepresentative		Company
Sacr	amento	CA		95825	916-456-4400
	City		State	Zip Code	Telephone Number
					reinhardt@mbkengineers.com
					E-mail
5.	Endorseme	ent of the proposed p	roject from the Local	Maintaining Agency (LMA):
We, t	he Trustees	of American River I	Flood Control District	approve this	s plan, subject to the following condition
			Name of LMA		
	☐ Condition	ons listed on back of	this form	Conditions Attached	✓ No Conditions
	_				_
Trus	stee		Date	Trustee	Date
				Trucks	
Trus	stee		Date	Trustee	Date

APPLICATION FOR A CENTRAL VALLEY FLOOD PROTECTION BOARD ENCROACHMENT PERMIT

6. Names and addresses of adjacent property owners sharing a common boundary with the land upon which the contents of this application apply. If additional space is required, list names and addresses on back of the application form or an attached sheet.

	Name	Address	Zip Code				
(see	e attached)						
197	Act of 1970? Yes Es or pending, give the name and address	n made of the proposed work under the Califo ☐ No					
SC	H No. N/A						
8.	When is the project scheduled for construc	ction? April 2018					
9.	Please check exhibits accompanying this a	application.					
	A. Regional and vicinity maps showin	g the location of the proposed work.					
	B.	the proposed work to include map scale.					
	C. I Drawings showing the cross section banks, flood plain,	n dimensions and elevations (vertical datum	?) of levees, berms, stream				
	D. Drawings showing the profile elevations (vertical datum?) of levees, berms, flood plain, low flow, etc.						
	E.	picting the project site.					
Incl	Include any additional information:						

DEPARTMENT OF WATER RESOURCES CENTRAL VALLEY FLOOD PROTECTION BOARD

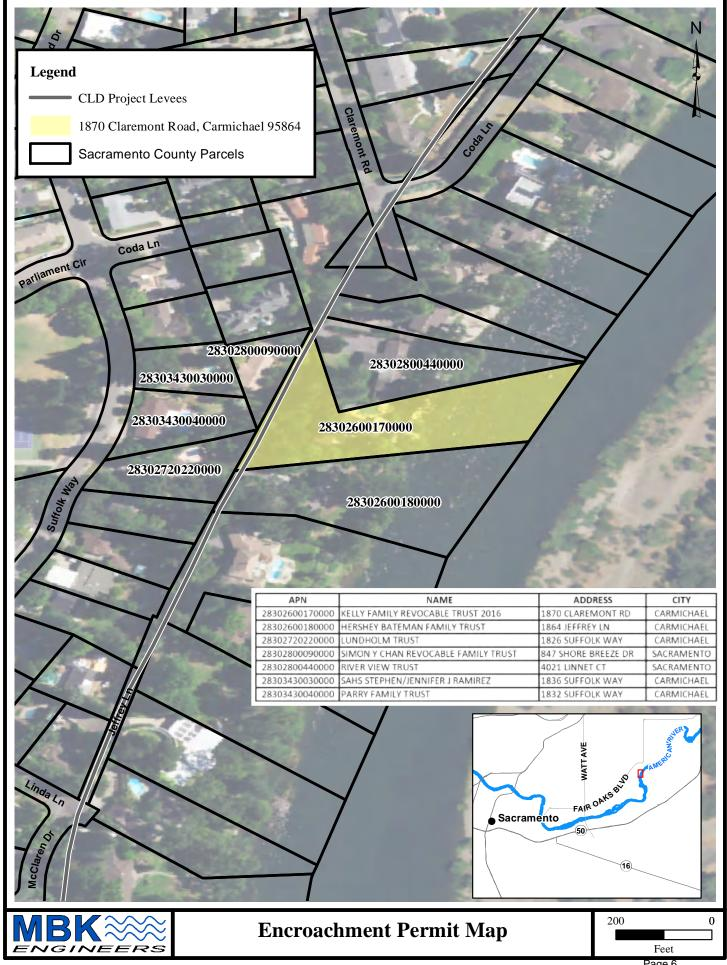
APPLICATION FOR A CENTRAL VALLEY FLOOD PROTECTION BOARD ENCROACHMENT PERMIT

				Α	pplication No.
					(For Office Use Only)
1.	Description of	of proposed work being sp	ecific to include all	items that will be covere	ed under the issued permit.
Con	struct a hor	me remodel and expans	ion on the downs	tream end of the exis	ting home footprint. The remodel
		•			d construction of a new wooden
		stair tread and authoriz	ation of existing o	concrete steps, brick p	oatio, wooden stairs, and a three-
foot	iron fence.				
2.	Project Location:	Sutter		County, in Section	28
	Township:		(N) (S), Range: 06		(E) (W), M. D. B. & M.
	Latitude:	38.5983	Longitude: -1		
	Stream :	American River	, Levee : <u>Ri</u>	ight Bank	Designated Floodway:
	APN:	283-0260-017			
3.	Casey Ke	ılly		of 1870 Claremont R	oad
		Name of Applicant / Land	Owner		Address
Carr	michael	CA		95864	916-414-1502
	City		State	Zip Code	Telephone Number
					ckelly@follettusa.com
					E-mail
4.	Ric Reinh	ardt		of MBK Engineers	
٦.	IXIC IXEIIIII	Name of Applicant's Repres	entative	or individual	Company
Saci	ramento	CA		95825	916-456-4400
<u>ouo.</u>	City		State	Zip Code	Telephone Number
					cosio@mbkengineers.com
					E-mail
5.	Endorseme	ent of the proposed projec	t from the Local Ma	intaining Agency (LMA)	:
		,		3 3 7 ()	
We, 1	the Trustees	of American River Flood	Control District	approve this	s plan, subject to the following conditions
	☐ Condition	ons listed on back of this fo	orm 🗸 Co	onditions Attached	☐ No Conditions
Tru	stee		Date	Trustee	Date
Tru	stee		Date	Trustee	Date

APPLICATION FOR A CENTRAL VALLEY FLOOD PROTECTION BOARD ENCROACHMENT PERMIT

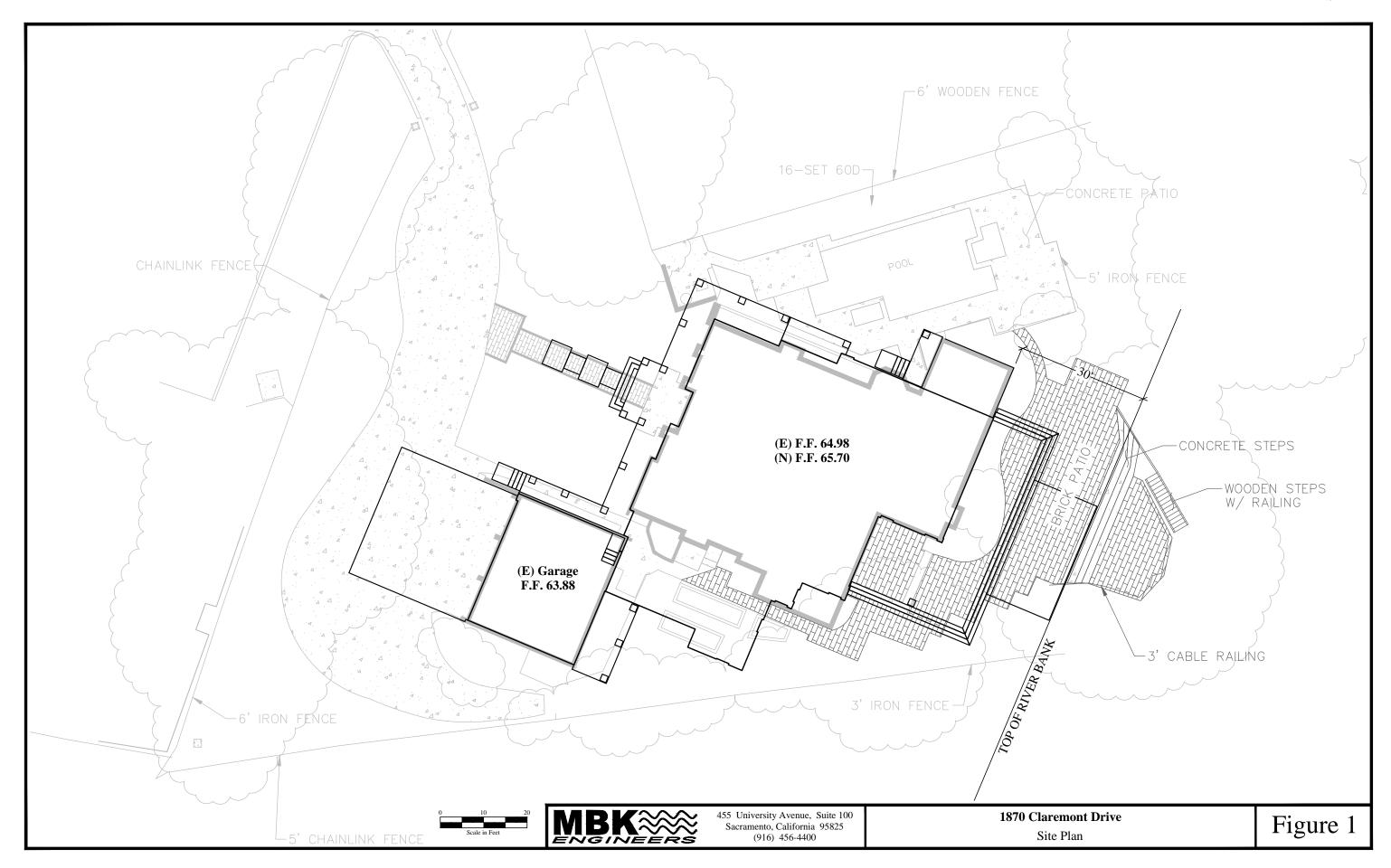
6. Names and addresses of adjacent property owners sharing a common boundary with the land upon which the contents of this application apply. If additional space is required, list names and addresses on back of the application form or an attached sheet.

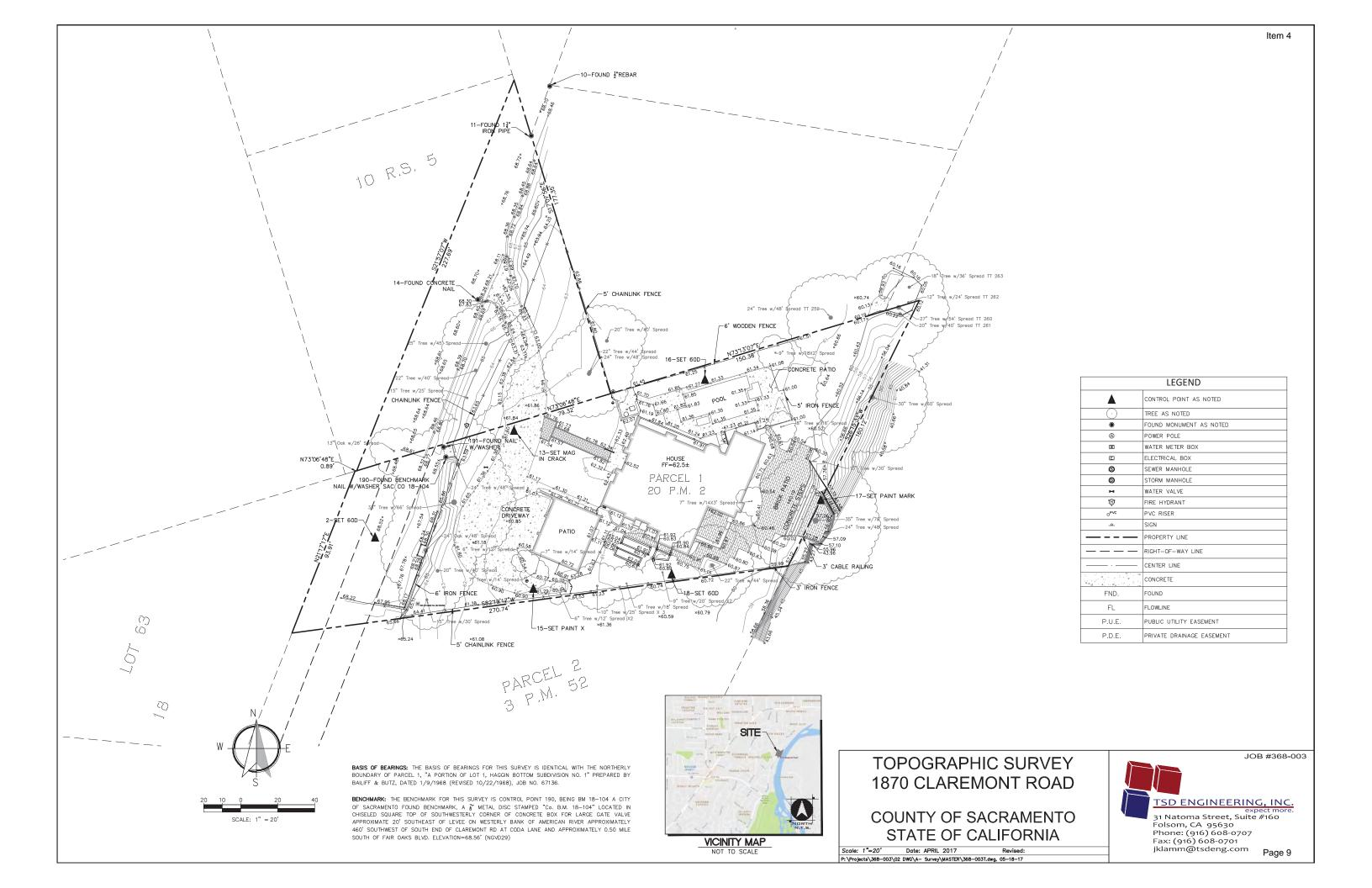
Name	Address	Zip Code				
(see attached)	_					
	_					
	_					
Act of 1970? Yes If yes or pending, give the name and additional actions are also as a second seco	peen made of the proposed work under the Cali ☐ No ☐ Pending ess of the lead agency and State Clearinghouse nty, 827 7th Street, Sacramento, CA 95814	e Number:				
SCH No. N/A	<u> </u>					
8. When is the project scheduled for cor	struction? April 2018					
Please check exhibits accompanying	this application.					
A. Regional and vicinity maps sh	owing the location of the proposed work.					
B.) of the proposed work to include map scale.					
 C.						
D.	elevations (vertical datum?) of levees, berms, flo	ood plain, low flow, etc.				
E. A minimum of four photograph	s depicting the project site.					
	Signature of A	pplicant Date				
Include any additional information:	Ç ,					

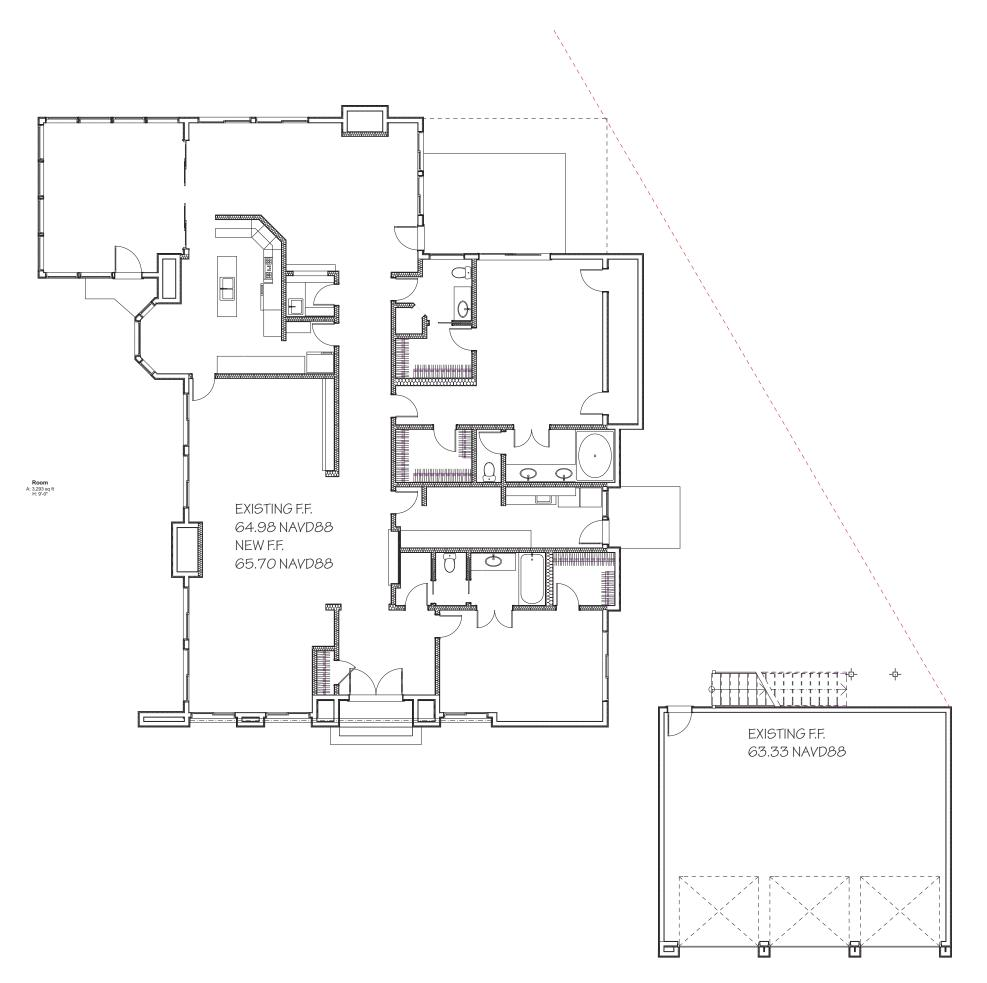


NAME CHANGE PERMIT FORM

A Permit Name Change is requested for Permit No. 7081, 7081-A, B Applicant Information: Last Name: Kelly First Name: Casey Middle Initial: Title: property owner Firm Name: Street Address: 1870 Claremont Road City, State and Zip: Carmichael, CA 95864 E-mail address: ckelly@follettusa.com Phone Number: 916-414-1502 Fax Number:_____ Location Information: Section: 28 Township: 09 N Range: 06 E County: Sacramento Stream: American River Description: Residential home with proposed remodel (7081), add septic and leach lines to the property (7081-A), and add landscaping features to the property (7081-B). Local Maintaining Agency: American River Flood Control District APN: 283-0260-017 Latitude: 38.5983 Longitude: -121.3318 Signature: Date:







FLOOR PLAN KEY NOTES

ALLOW FOR SPILLS TO DRIVEN 2013 CKC R200.1
GLAZING

FOR GLAZING STORM SHAZARDOUS LOCATIONS IS REQUIRED TO BE GLAZED WITH SAFETY GLAZING. 2013 CKC SECTION.
ROD.

FOR GLAZED WITH SAFETY GLAZING. 2013 CKC SECTION.
ROD.

FOR ANY OFFERSE WINDOW WITH A SILL HAT'S LICATED LESS THAN OFFERSE WINDOW WITH A SILL HAT'S LICATED LESS THAN 2014 ADOLT THE PRINCIPLE PLOOR AND MORE WITH A SILL HAT'S LICATED LESS THAN 2014 ADOLT THE PRINCIPLE PLOOR AND MORE WITH A SILL HAT'S LICATED LESS THAN 2014 ADOLT THE PRINCIPLE PLOOR AND MORE WITH A SILL HAT'S LICATED LESS THAN 2014 ADOLT THE PRINCIPLE WINDOW WITH A SILL HAT'S LICATED LESS THAN 2014 ADOLT THE PRINCIPLE WINDOW WITH A SILL HAT'S LICATED LESS THAN 2014 ADOLT THE PRINCIPLE WINDOW WITH A SILL HAT'S LICATED LESS THAN 2014 ADOLT THE PRINCIPLE WINDOW WITH A SILL HAT'S LICATED LESS THAN 2014 ADOLT THE PRINCIPLE WINDOW WITH A SILL HAT'S LICATED LESS THAN AND A SILL HAT'S LICATED LESS THAN A SHE'RE AND THE SILL HAT'S LICATED LESS THAN A SHE'RE AND

2 4* DEEP UPPER CABNETS ABOVE REPROGRATOR.

UPPER CABNETS SHALL BE ANNIMUM GT 19" ABOVE
MANUACHERS SEQUENCEMENTS WITH CLEARANCES
SPOOPE MINIMUM CLEARANCES TO COMBUSTIBLE
MATERIALS FER CMC 916 AND UMC 508.6.

CLEARED STAR TEXA TO THAVE A NUMBLAM METAL

LEGSTHAN 10" 2.013 CMC 2813.17.4.

LEGSTHAN 10" 2.013 CMC 2813.17.4.

LEGSTHAN 10" 2.013 CMC 2813.17.4.

BUILDING, 2013 CMC 504.3.

CINCRY EVERT SHALL NOT EXCEED A COMBINED VERTICAL. AND HORIZORTAL LENGTH OFF-4* INCLUDING TWO (2) 90 DEGREE ELROWS ID MESSE VENT CALCS ARE PROVIDED. 2013 CMC 504.3.1.2.

SHACK-DRAYT DAMPER IS REQUIRED AT THE DRIVER VENT. 2013 CMC 504.3.1.2.

VENT. 2013 CMC 504.3.

Li A DOMESTIC CLOTHES DRYER MOISTURE-EXHAUST DUCT SHALL BE 4" IN DIAMETER, 17P. 2013 CBC 504.3.

LS WASHER DRAIN PAN. DRAIN TO EXTERIOR.

LG TILE DAM AREA BELOW WASHER, DRAIN TO EXTERIOR.

FLOOR PLAN KEY NOTES

BATHROOMS

If all, where a coper or eight shall be nestalled in an area of 20° aleas, with him 24° clear from the provide of the term of the front of th MATERICAGET TO BE LOW FLOW WITH A AMADISAN AMADISAN AMADISAN CARRY OF 12 26 ALIAND FERRILISH 2015 CPC 400.2 C.

SPROVED ROMODUAL CONTROL VALVES OF THE PRESONER PARAMETER FOR REPORT AND STREET OF THE REPORT OF THE MEMBARY AND STREET OF THE MEMBARY CONTROL WAS CONTROL WAS

+64* (CURTAN ROD AT +607) (OBSCURED TEMPRED)
GLASS ENLICEURE, AND DEAL LUMINIMISTRATE)
EXPENDING THE SHOWER AND FLOOK SHOWER HAD
AND THEREFOLD GLASS ENLICEURE, AND DEAL
AND THEREFOLD GLASS ENLICEURE, AND DEAL
ELASTINGED FLASHING IN ENTRE NICHE PROXITO
SCRICTIC COM.

FIREPLACE
FIRE FARRICATED ACTORY -BULLT FREFLACE INSTALL
AND DUES SHALL BE IN ACCORDANCE WITH THE

BULDONS WITH THE BIND OF THE PRY NOT MORE THAN 2 CASE OF THE LIST TIME LIST ORDER TO SERVICION.

FIREPLACE

IF IFEE PROCESSOR TO PACTORY BULL TERPLACE. INSTALL MADULE SHALL BE IN ACCORDANCE WITH THE MADULE SHALL BE IN ACCORDANCE TO THE ANALYSIS OF THE WASHINGTON BE AND APPROVAL IN FORMATION AND ACCORDANCE WITH THE MADULE SHALL BE IN ACCORDANCE AND APPROVAL IN THE MADULE SHALL BE IN ACCORDANCE AND ADMINISTRATION AND A

☐ 4944 Windplay Drive Suite #116 El Dorado Hills, CA 95762 Cell: 916.343.3737 (main)

KELLY RESIDENCE

CASEY AND JOAN

1870 CLAREMONT ROAD CARMICHAEL, CA 95864

EXISTING MAIN

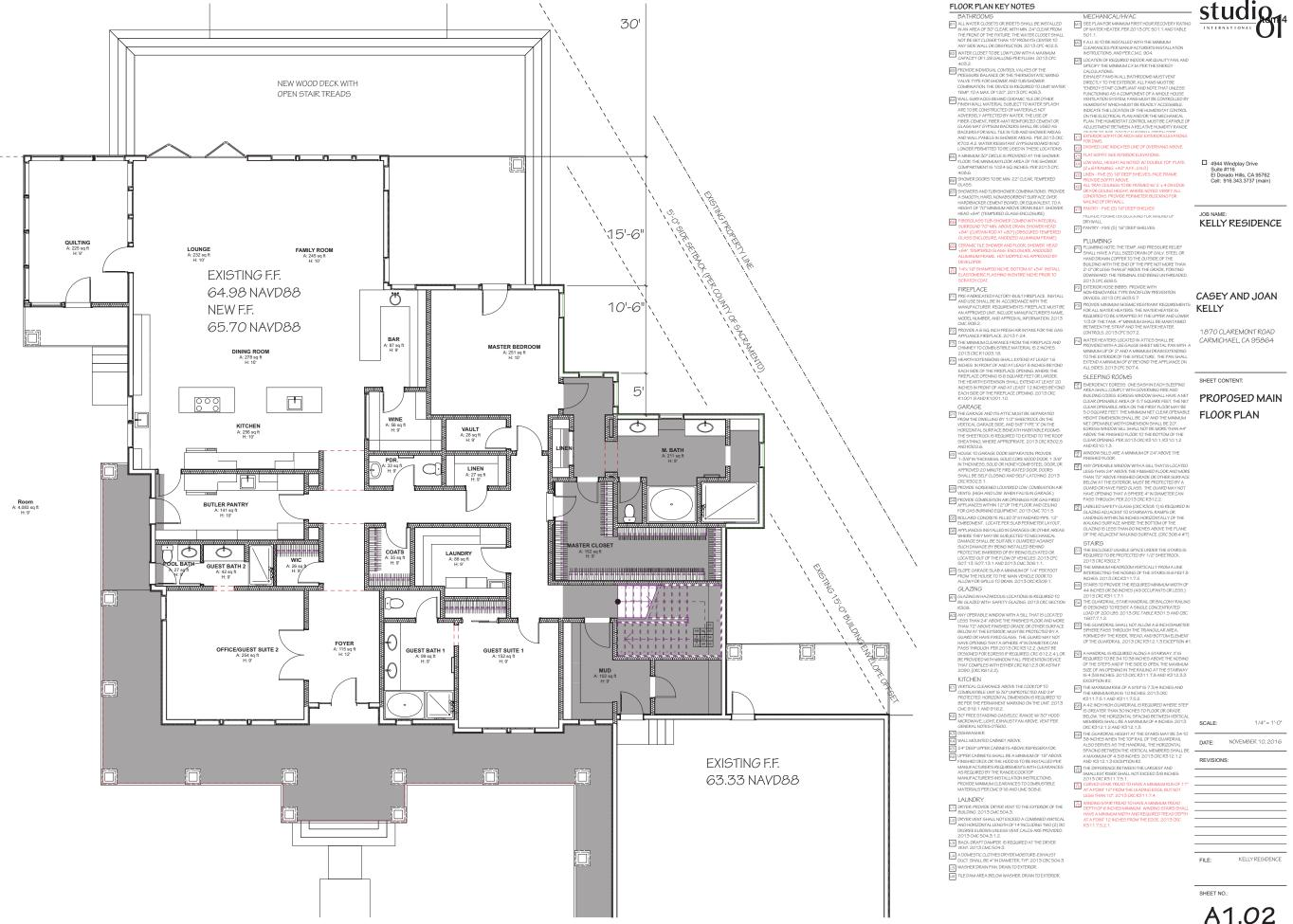
1/4" = 1'-0" DATE: NOVEMBER 10, 2016

KELLY RESIDENCE

SHEET NO.:

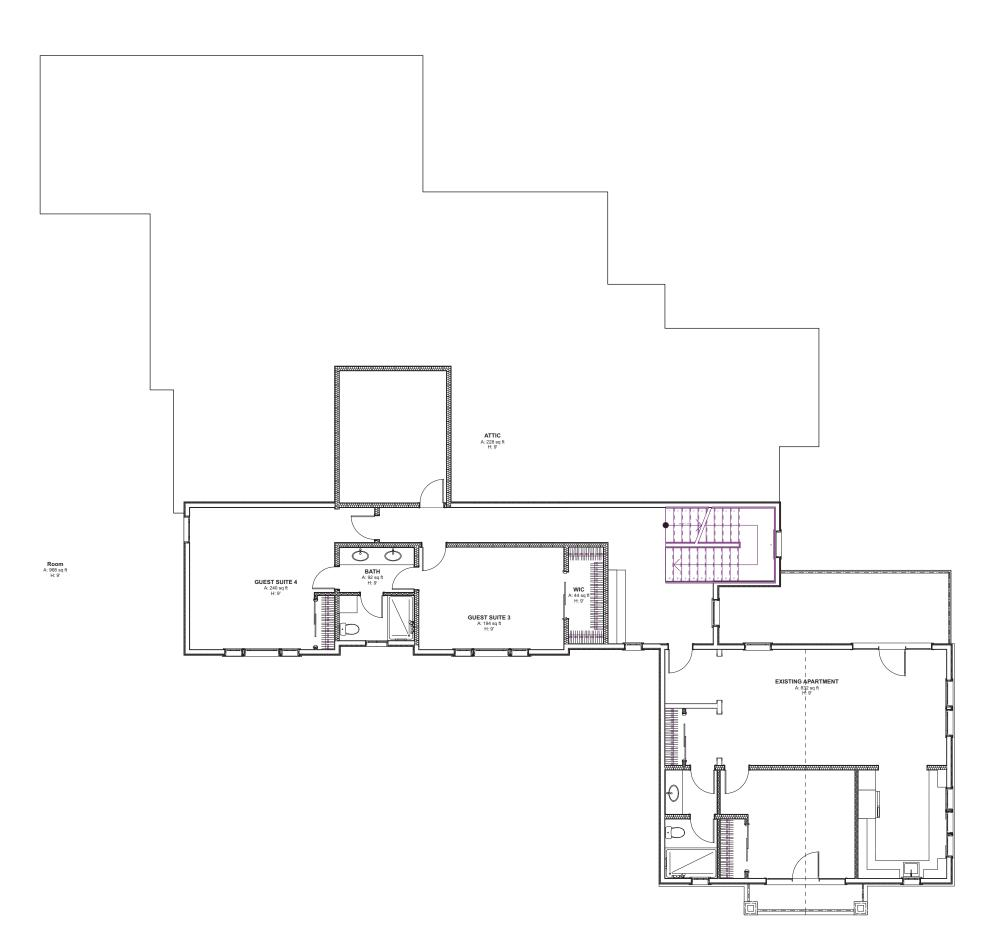
A1.01

EXISTING MAIN FLOOR PLAN



PROPOSED MAIN FLOOR PLAN

1/4" = 1'-0"



FLOOR PLAN KEY NOTES

INTERSECTION OF THE STARS IS GIVEN TO AMMINIUM OF THE PICK TO INTERSECTION OF THE STARS IS GIVEN IN THE STARS IS GIVEN TO ALLOW A GIVEN THE STARS IS GIVEN THE STARS IN GIVEN THE STARS IS GIVEN THE STARS IN GIVEN THE STARS IS GIVEN THE STARS IN GIVEN THE STARS IS

24* DEEP UPPER CABNETS ABOVE REFRIGERATOR.

32 UPPER CABNETS GABLE BE A MINIMUM OF 10 PABOVE
MINIMUM CAST AND THE AVABICATION OF INSTALLED PER
MANUFACTURES SEQUENCEMENTS WITH CLEARANCES
AND REGULATED THE PARAGECTORISECTIONS.
PROVIDE MINIMUM CLEARANCES TO COMMUSTIBLE
MATERIALS PER CMC 916 AND LIMC 508.6.

VENT. 2013 CMC 504.3.

A DOMESTIC CLOTHES DRYER MOISTURE-EXHAUST DUCT SHALL BE 4" MDIAMETER, TYP. 2013 CBC 504.3.

WASHER DRAIN PAN. DRAIN TO EXTERIOR. L6 TILE DAM AREA BELOW WASHER, DRAIN TO EXTERIOR.

FLOOR PLAN KEY NOTES

BATHROOMS

FRANCE COSETS OF RIDETS SHALL BE NSTALLED IN AN AREA OF 30°C LEAR, WITH MIN 24° CLEAR FROM THE PROVIDE OF THE PERSON OF THE PERS CLEARANCES PER MANUFACTURES SISTALLATION

AND CONTROL OF 126 ADJUNCT FOR YOUR ADJUNCTION AND PERES MANUFACTURES SISTALLATION

AND CONTROL OF 126 ADJUNCT FOR YOUR ADJUNCTION AND PERES SISTALLATION

PROVIDE BROUNDALL CORTING VALVES OF THE

PRESIDER BRAINED OF THE HEBMOSTATIC MONG

VALVE TYPE FOR HOWER AND TUBSHOWER

COMBINATION THE EVEY ES REQUIRED TO LIMIT WATER

TEMP. TO ANAL OF 122 C. 2013 TOC AGD.3.

MILL SURFACES BEHIND CERAMOT TILE ORD THERE

PRINCH WALL BEHIND CERAMOT TILE ORD THEM ADJUNCTION AND PERES ALL PARS MUST BE

TOWNERS AND ADDUBLES OF THAT THE SIGNER

AND WALL PANES BHO SER AND THE THE LIBE OF

PIBER CEBENT FERROM THE SIGNER

AND WALL PANES BHO SER ASSESS SHALL BE LIBED AS

BACKETS FOR WALL TILE IN THE SIGNER

AND WALL PANES BHO SER ASSESS SHALL BE LIBED AS

BACKETS FOR WALL TILE IN THE SIGNER

AND WALL PANES BHO SER ASSESS SHALL BE LIBED AS

BACKETS FOR WALL TILE IN THE SIGNER

AND WALL PANES BHO SER ASSESS SHALL BE LIBED AS

BACKETS FOR WALL TILE IN THE SIGNER

COMPARTMENT IS 102-450 AND SHOWER ASSESS SHALL BE LIBED AS

DEFENDENCE AND TUBSHOWER COMBINATIONS: PROVIDE

ASSOCIATION AND TUBSHOWER COMBINATIONS: PROVIDE

ASSOCIATION AND TUBSHOWER COMBINATIONS: PROVIDE

ASSOCIATION AND TUBSHOWER COMBINATIONS: PROVIDE

PROVIDED AND TUBSHOWER ASSESS SHALL BE SHOWER

HEAD 4-84 (TEMPERED GLASS OF ELICIDATE)

DEPONDER SOURCE AND TUBSHOWER ASSOCIATIONS

PROVIDED AND TUBSHOWER COMBINATIONS: PROVIDE

ASSOCIATION AND TUBSHOWER ASSOCIATIONS AND TUBSHOWER ASSOCIATIONS

PROVIDED AND TUBSHOWER COMBINATIONS: PROVIDE

ASSOCIATION AND TUBSHOWER ASSOCIATIONS AND TUBBHORY CONTROL OF THE ASSOCIATION AND TUBBHORY CONTROL OF THE

+64* (CURTAN ROD AT +607) (GREGURED TEMPERED GLASS ENLIGHER, MODEL STATEMENT OF THE PERSONNE RELEF THE PERSONNE AND PRESSURE RELEF THAN 165 FEMALED AND PRESSURE RELEF THAN 16

ELASTOLABER OF LATING INSTITUE INCHES PROOF TO SCHAPE TO A SHAPE TO A SHAPE THE SHAPE OF SHAPE IN SHAPE AND SHAPE THE SHAPE OF SHAPE IN SHAPE AND SHAPE AND

LAUNDRY

The property of the exterior of the e

☐ 4944 Windplay Drive Suite #116 El Dorado Hills, CA 95762 Cell: 916.343.3737 (main)

KELLY RESIDENCE

CASEY AND JOAN

1/4" = 1'-0" DATE: NOVEMBER 10, 2016

SHEET NO.:

A1.03 REMODE 12

FILE: KELLY RESIDENCE



☐ 4944 Windplay Drive Suite #116 El Dorado Hills, CA 95762 Cell: 916.343.3737 (main)

JOB NAME: KELLY RESIDENCE

ELEVATION NOTES

- REFER TO GENERAL NOTE SHEETS FOR PLAN GENERAL NOTES.

CASEY AND JOAN KELLY

1870 CLAREMONT ROAD CARMICHAEL, CA 95864

SHEET CONTENT:

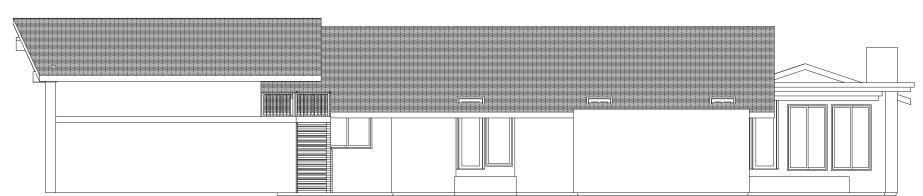
EXISTING **ELEVATIONS**

SCALE: 1/4" = 1'-0"



REAR ELEVATION

LEFT ELEVATION



RIGHT ELEVATION



FRONT ELEVATION

SCALE: 1/4" = 1'-0"

SCALE:	1/4" = 1'-0"
DATE:	NOVEMBER 10, 2016
REVISION	S:
FILE:	KELLY RESIDENCE

SHEET NO.:

A2.01

REMODE 13

FRONT ELEVATION

SCALE: 1/4" = 1'-0"



ELEVATION KEY NOTES



JOB NAME: KELLY RESIDENCE

CASEY AND JOAN

KELLY

1870 CLAREMONT ROAD CARMICHAEL, CA 95864

SHEET CONTENT:

NEW FRONT AND REAR **ELEVATIONS**

1/4" = 1'-0" DATE: NOVEMBER 10, 2016

SHEET NO.:

A2.04 REMODEage 14

KELLY RESIDENCE



ELEVATION KEY NOTE

- 1 SURFACE WATER WILL BE DRAINED AWAY FROM TH BUILDING FOR AT LEAST THE FIRST 1 O FEET WITH A MINIMUM GRADE OF 6 INCHES, WHERE THIS REQUIREMENT CANNOT BE MET AND ALTERNATE METHOD WILL BE REQUIRED PRE 2013 (20.2.0401.)
- ELTEROR WALLS 1 CONT STUCCO SYSTEM. MIN 3/8th 11HC. OR WORSE WISE LATE OF WARD WELL OF WORSE WISE LATE OF WORSE WISE LATE OF WORSE WISE LATE OF WARD LATE OF GRADE TO BUILDING PAPER WITH CORROSION RESISTANT WELF SIGNED AT SARE LATE AND PLASTEST COUNTY WITH COR CHAPTER 25 PER 2013 CRC R106.1.1 AM CKC SECTION 8703.
- 3 ROOFING: STANDING SEAM METAL, CONCRETE TILE OF ASPHALT SHINGLE ROOFING AS SELECTED BY THE OWNER, SEE SECTIONS FOR SLOPE. SEE ROOF PLAN, DETAILS, AND GENERAL NOTES.
- ADHERED EXTERIOR STONE VENEER, STYLE AS SELECTED BY OWNER, HEIGHT AS NOTED ON ELEVATIONS. PER 2013 CRC R703.12. LIST MANUFACTURER AND ESR REPORT #.
- R703.6.2.1. SEE DETAILS.

- 7 CORROSION RESISTANT ROOF TO WALL FLASHING. S
 - COOF DETAILS. CORROSION RESISTANT METAL VENT
 - 10 LIGHTED ADDRESS NUMBER.
- 12 2 x 8 RAKE BOARD, U.N.O.
- 13 COMPOSITE SHUTTERS, PER BUIL
- WROUGHT IRON DECORATIVE BASKET

 BRICK TRIM, U.N.O.
- 2 12 3 13 4 14 5 15 6 16 7 17 8 18 9 15
- 4944 Windplay Drive Suite #116 El Dorado Hills, CA 95762 Cell: 916.343.3737 (main)

JOB NAME: KELLY RESIDENCE

- OFING TILE MFGR OPTIONS:
- ** WINDOW "HEAD" HEIGHTS:
 ** 151 FLOOR = 8'-0', U.N.O. ON EXTERIOR ELEVATIONS
 ** 2ND FLOOR = 8'-0', U.N.O. ON EXTERIOR ELEVATIONS
 ** DOOR HEIGHTS AN OTEO ON PLANS, (ALIGN
 ** ADJACENT WINDOW HEADER HEIGHTS WITH DOOR
- L EXTERIOR WALLS: 3 COAT STUCCO SYSTEM, MIN 7/ THICK, OVER CORROSION RESISTANT EXPANDED METAL, OR WOVEN WIRE LATH, OVER MIN. 2 LAYERS G GRADE "D' BUILDING PAPER, WITH CORROSION RESISTANT WEEP SCREED AT BASEL LATH AND PLASTER TO COMPLY WITH CBC CHAPTER 25, PER
- M. EXTERIOR SOFFITS: 3 COAT STUCCO SYSTEM. M 7/8" THICK, OVER HIGH-RIB CORROSION RESISTAL EXPANDED METAL LATH, OVER MIR. 2 LAYERS OF GRADE "O" BUILDING PAPER, OVER SHEATHING. I. AND PLASTER TO COMPLY WITH DEG CHAPTER 2E 2013 CRC R106.1.1 AND CRC SECTION R703.

CASEY AND JOAN KELLY

1870 CLAREMONT ROAD CARMICHAEL, CA 95864

SHEET CONTENT:

NEW LEFT AND RIGHT ELEVATIONS

RIGHT ELEVATION

SCALE: 1/4" = 1'-0"



SCALE: 1/4° = 1°-0°

DATE: NOVEMBER 10, 2016


REVISIONS:


FILE: KELLY RESIDENCE


SHEET NO.:

A2.05
REMODE 15









☐ 4944 Windplay Drive Suite #116 El Dorado Hills, CA 95762 Cell: 916.343.3737 (main)

JOB NAME: KELLY RESIDENCE

CASEY AND JOAN KELLY

1870 CLAREMONT ROAD CARMICHAEL, CA 95864

SHEET CONTENT:

3D Images

SCALE: 1/4" = 1'-0"

DATE: NOVEMBER 10, 2016

DEV//CIONIC

FILE: KELLY RESIDENCE

SHEET NO.:

A3.02

REMODE age 16









CASEY AND JOAN KELLY

1870 CLAREMONT ROAD CARMICHAEL, CA 95864

SHEET CONTENT: Interior Elevations













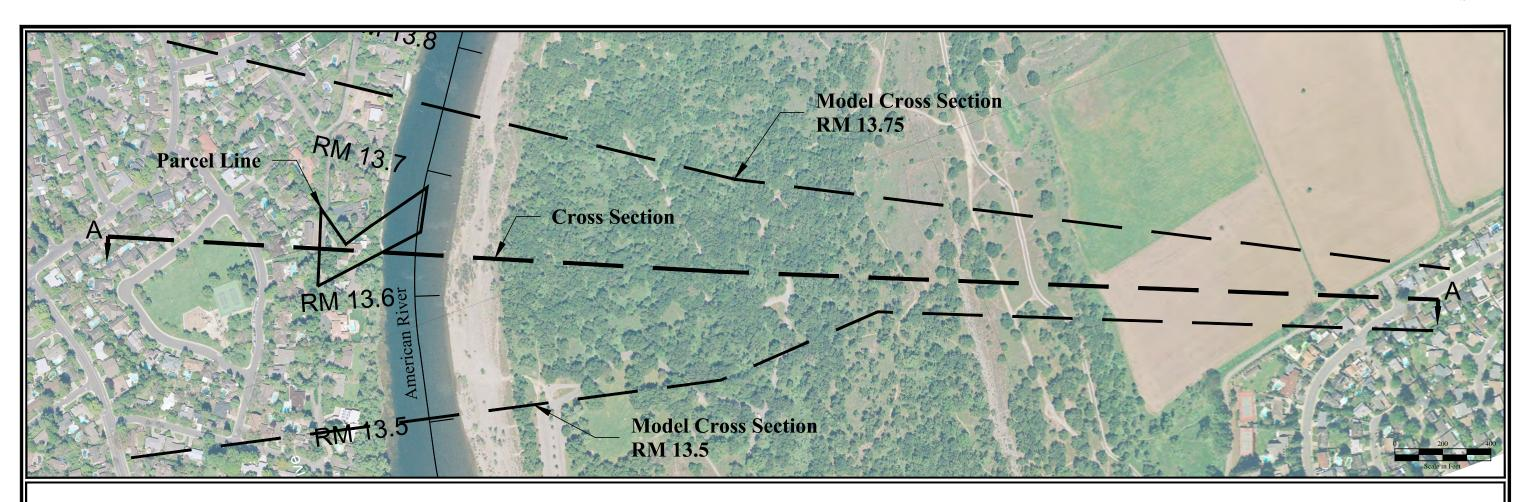


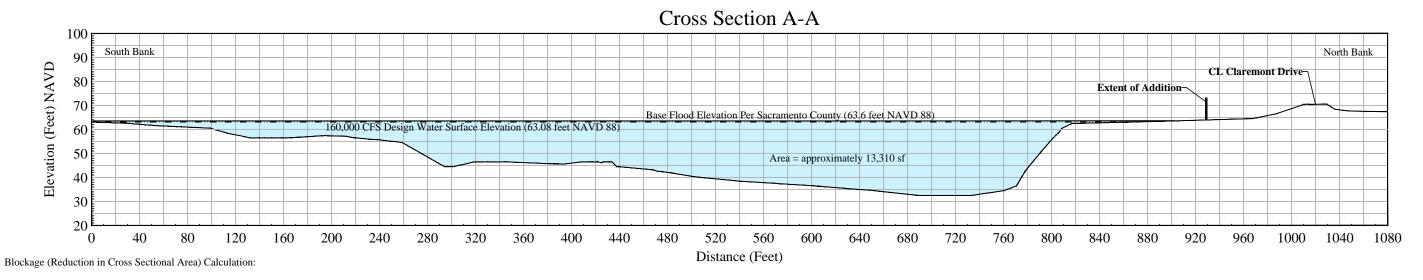
DATE: NOVEMBER 10, 2016

KELLY RESIDENCE

SHEET NO.:

A3.01 REMOD**Ea**ge 17





Additional Area within floodway: 37' largest cross sectional length of addition x 0.6' depth = 22.2 sf Cross sectional area of floodway to design WSE*: approximately 13,310 sf Percentage of cross sectional area reduction**: 0.17%

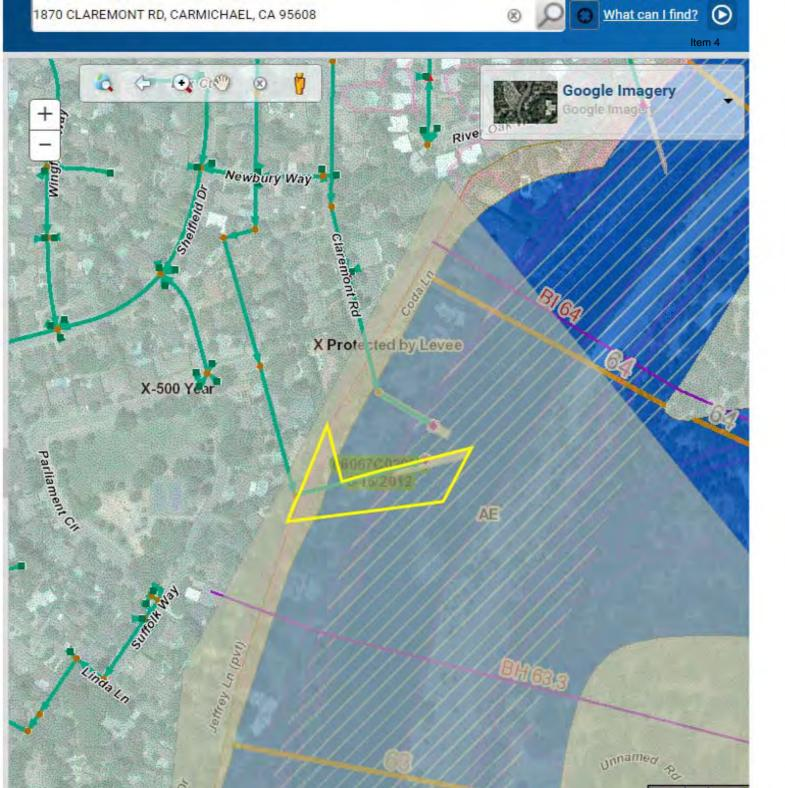
*Current 200-year design flow for American River does not reach the proposed addition, therefore this is a conservative calculation using the BFE provided by the county and the design flow cross sectional area. Therefore this calculation is as conservative as possible.

**There are no significant waterside blockages and the home enlargement is located downsteam of the original home, therefore there is no actual additional significant blockage proposed within the floodway and the only impact is to cross sectional storage within an approximate 25 foot distance.



455 University Avenue, Suite 100 Sacramento, California 95825 (916) 456-4400 **1870 Claremont Drive**Plan View and Cross Section

Figure 1



Base Flood Elevation is about 63.6' (datum NAVD88)

Gary Way

George H. Booth, P.E., C.F.M Senior Civil Engineer - Drainage | Department of Water Resources 827 Seventh Street, Room 301 | Sacramento, CA 95814 Office: (916) 874-6484 | Fax: (916) 874-3789 www.waterresources.saccounty.net

NOTES TO USERS

p is for training the Mahamal Proof Insurance Program II increasely identify as awas status to recording perforance from local sources of small size. The community may repository should be to possible updated or additional flood hazard information.

in most dataled information in areas where Base Flood Elevations midd floodways have been distanced users are encouraged to consult of finelies and Floodway Class exists "animizely of Silvente Elevations of melties and Floodway Class exists "animizely of Silvente Elevations M. Users should be aware that BFEs shown on the FRM represent wholehood levelsone. These BFEs are intended for flood insurance urposes only and should not be used as the sole source of flood programmed from the programmed of the sole source of flood house of the sole source of the sole of formation. Accordingly, flood elevation data presented in the FIS hould be infined in conjunction with the FISM for purposes of floor and/or According the delevation with the FISM for purposes of floor and/or floodware meabiguing.

Base Flood Elevations shown on this map apply only lendward of in American Vertical Datum of 1989 (NAVID 68). Uses of the FRRM such that closest fore clevelation are also provided in the Summary of Elevations tables in the Food Insurance Study record for this jurisdiction. See Yorkin in the Summary of Stellwate Devations states should be used for the Charlest Contract of Charlest Devations states should be used for non-action floodish management purposes when they are higher than forth shown on this FRRM.

es of the **floodways** were computed at cross sections and interpolated cross sections. The floodways were based on hydraulic considerations and to requirements of the National Flood Insurance Program. Ploodway, and other pertinent floodway data are provided in the Flood Insurance orthor this juriadiction.

areas not in Special Flood Hazard Areas may be protected by flood structures. Refer to Section 2.4 "Flood Protection Measures" of the surance Study report for information on flood control structures for this or.

ection used in the preparation of this map wais California State Plane (IPRSCOME 1400). The horizontal datum was NAD 88, GRS80 Differences in durant aprend projection or State Plane zones used in suction of FRMs for adjacent jurisdictions may result in sight positional es in mate features across jurisdiction boundaries. These differences do the socuracy of the FIRM.

evaluation on this map are referenced to the North American Vertical Datum. These food elevations must be compared to structure and ground is referenced in the same vertical datum. For information regarding to between the National Geodetic Vertical Datum of 1952 and the medican Vertical Datum of 1964, with the National Geodetic Survey. et tetn //www.nos.nosa.gov.or.contact the National Geodetic Survey at engladdress:

mation Services INGS12 errus12 Geodetic Survey #9202 EVent Highway ring, Maryland 20910-3282 3-3242

in current elevation, description, analisis location information for bench shown on this map, please contact the Information Services Branch National Geoletic Survey at (301) 713-3242, or wat its website at winds tooks dow.

sp information shown on this FIRM was provided in digital format by the 4 Sacramento Water Resources Department. This information was derived, this officeholds produced with 6-rinch prefer resolution and 3,3-foot 4 securacy from aerital photography dated March 2001.

ap may infect more detailed and up-to-date stream channel rations than those shown on the pervicus. FIRM for this production. The is and foodway that were translated from the produce. FIRM may should suit to conform to these new should retain configurations. As a result, I Profiter and Floodway Data tables in the Flood featurance Suchy Report including suit foodway Data tables, in the Flood featurance Suchy Report including suit foodway Data tables.

te limits shown on this map are based on the best data available at the utilication. Because dranges due to annexations or de-annexations may seried after the map was published, map users should contact appropriate ity officials to verify current corporate limit locations.

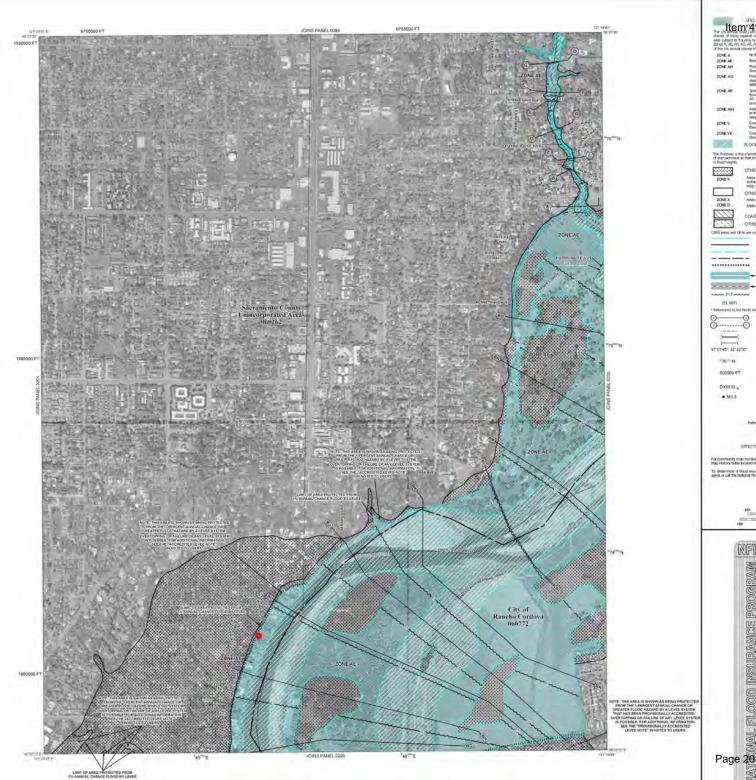
efer to the separately printed Map Index for an overview map of the howing the layout of map panels, community map sepository addresses, string of Communities table contaming National Flood insurance Program is each community as well as a listing of the panels on which each y's location.

by a science. Which products associated with this FIRM visit the Map Center (MSC) website is http://msc.fenn.gov_Available products may reviously issued claters of Map Change, a Flood timusence Study Report, igital versions of this map. Many of these products can be ordered or directly from the MSC within.

ave questions about this map, how to order products or the National sourance Program in general, please call the FEMA Map Information be (FMMS) at 1-877-FEMA-MAP (1-877-336-2627) or vise the FEMA of http://www.fema.gov/business/nto.

ted Lerce Notes to Users: Check with your local community to abbin committon, such as the externaled level of profestion provided riskform miss the "specimal manufactions level and foreigneous youth offse, on the level of the profession of the specimal specimal risk are in residual misk areas, properly owners and manufacts are encouraged to the profession of the on on tood resource or interested parties should visit the FEMA Vyfetsle at a first good profession of the p

nally Accredited Lever Notes to Users: Check with your local anally Accredited Lavee Notes to Users: Check with you lock you obtain one of the Experiment of the Sectional Bright of profiction, inhich may acceed the Experiment annual-chance level and prefix of inhibit or profit of the Section Section 1 and the Section Section 1 and the Section Section 1 annual Section 1



LEGEND

SPECIAL FLOOD HAZARD AREAS SINGECT TO IMUNO

ITEM PLANT FLOOD HAZARD AREAS SINGECT TO IMUNO

WHAT HAD (100 MR HOO), NO VEYIN IN THE BOOK IN THE ROOD HAD

OF SHIP MARKET OF MOODED IN THE SHIP THE SECURITION HAD IN

ZONE AE ZONE AH no flaw flood Elevators determined

Fixed depths of I, to 3 feet (variety sheet flow on sloping to depths determined. For even of silvaria to fixeding, determined. ZOME AG

ZONE ANY

20NE VE FLOCOWAY AREAS IN ZONE AE

ZONEX

(EL 187)

76 N 800000 FT

· M1.5

OTHER AREAS ZONE X

OTHERWISE PROTECTED AREAS (OPAs)

0.7% arrow stoney footban bronder

Floodway boundary Zone D boundary

(BH) and OF+ bounder

Boundary dividing Special Flood Hazard Area 2 touristary dividing Special Flood Hazard Areas of diff. Flood Blasiflone, flood depths or flood viscoties. ----

Size Food Shoston value where uniform within some; in feet* can vertical Circum of 2005. Referenced to the North Don-separite

Traces him. Head or Reserved Bridge

DX5510 x

EFFECTIVE DATE(S) OF REVISIONS) TO THIS PLANE



NFIP PANEL 0202H

PROGRAM

FLOOD INSURANCE

FIRM FLOOD INSURANCE RATE

SACRAMENTO COUNT CALIFORNIA AND INCORPORATED AREAS

PANEL 202 OF 705

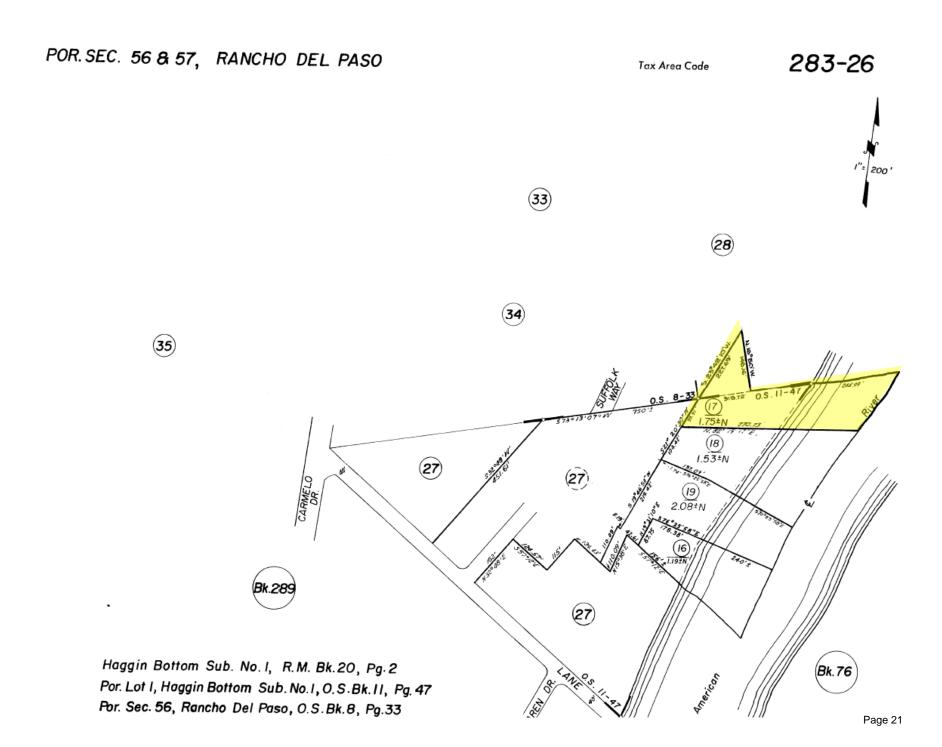
(SEE MAP INDEX FOR FIRM PANEL L.

COMMUNITY HANGED PANEL ALCHE DORDOVÁ DITY OF 188773 6000 ACRAMBATOLOSANTY 886802 6279

MAP NO 060670



AUGUST 1







THE RECLAMATION BOARD

P. O. Box 9137, Sacramento, CA: 95816



December 28, 1973

File No.: 3005.05.300 Application No. 7081B

Mr. John B. Lewis 1870 Jeffrey Lane Carmichael. CA 95608

Dear Mr. Lewis:

Enclosed in duplicate is Order by The Reclamation Board made at its meeting held December 14, 1973 in connection with your application for approval of plans.

CONDITION ONE

Under Condition One of the Board Order you are required to submit one copy of the Order, with acceptance endorsed thereon, to this office. A signed copy should be returned without delay even though you may not intend immediate completion of your project.

CONDITION THREE

Under Condition Three of the Board Order you are required to advise the Department of Water Resources before beginning the work covered by your application at least three days prior to the commencement of the work. We have enclosed for your convenience an addressed and stamped postcard.

Sincerely yours,

Assistant Secretary

Reclamation Board

HJS:

Enclosure

cc: U. S. Army Corps of Engineers

SRB

ORDER F THE RECLAMATION BOARD

Application No. 7001-B

The application of

Mr. John B. Lewis 1870 Jeffrey Lane Garmichael, CA 95608

for approval of pl

to landscape the right bank levce berm, around the house on the American River. Section 56, T. 9 N., R. 6 E., M.D.D.&M. Sacramento County. (Levce Mile 0.2, Maintenance Area No. 11)

having been set for hearing on the 14th day of December, 1973 and said application

having been heard on said day: Now THEREFORE, IT IS

ORDERED, That said application and said plans be, and the same are hereby approved, and permission to proceed with the work in accordance therewith is hereby granted, subject to the following conditions:

GENERAL CONDITIONS

ONE: That this order, with its terms, conditions, and reservations, shall be null and void and ineffective for any purpose whatsoever until applicant, or the duly authorized agent thereof, shall accept in writing and return this Order to the Reclamation Board not later than 60 days after the date the Board heard and approved said application and plans; and agrees to all the terms, conditions, and restrictions hereof, which said acceptance and agreement shall be endorsed upon a copy of this order, in the form provided therefor, which form is hereby made a part of the substance hereof;

TWO: That this approval of plans does not carry with it permission to construct any works on lands owned by the Sacramento and San Joaquin Drainage District, nor on any other lands whatsoever.

THREE: That the work hereunder shall be accomplished under the direction and supervision of the State Department of Water Resources, and applicants shall conform to all requirements of said Department; and applicant shall notify said Department of Water Resources, P.O. Box 388, Sacramento, phone 445-8458, at least three days prior to commencement of the contemplated work.

FOUR: That applicant shall pay any and all reasonable expenses which the Reclamation Board or the Department of Water Resources shall find it necessary to incur for the purpose of assuring the board or the Department that this order is being and has been complied with by applicant and that the work is performed in conformity with the plans herein approved.

FIVE: That applicant shall at the applicant's sole cost and expense, remove, alter, relocate or reconstruct all or any part of the work herein approved immediately upon the order of the Reclamation Board so to do, and in the manner prescribed thereby, should said work or any portion thereof not conform to the provisions of this order, or should said work or any portion thereof be injurious to or damage any works necessary to any plan of flood control of the Reclamation Board or the Legislature or should it interfere with the successful execution, functioning or operation of any such plan of flood control, or should such removal, alteration, relocation or reconstruction be necessary under or in conjunction with any present or future flood control plans for the area in which the work herein approved is to be accomplished, and in case applicant delays acting upon any such order of the Reclamation Board, the Board may proceed to perform the required work and the cost thereof shall be paid by applicant.

SIX: That the maintenance of the landscaped area shall conform to standards contained in the "Guide for Vegetation on Project Levees", adopted by The Reclamation Board on December 1, 1967, and revised September 5, 1969.

SEVEN: That no further landscaping or encroachments within the project works, not covered by this application, shall be permitted without prior approval of The Reclamation Board.

STATE OF CALIFORNIA COUNTY OF SACRAMENTO Office of the Reclamation Board

ss.

I **HOWARD J. SULLIVAN** do hereby certify that the above and foregoing is a true and correct copy of an Order made by said Board at the above indicated meeting.

IN WITNESS WHEREOF, I have hereunto set my hand and affixed the official seal of the Reclamation Board,

21st day of December

HOWARD J. SULLIVAN Assistant Secretary

The undersigned and heretofore named applicant, or the applicant's tury authorized agent, hereby accepts the above and foregoing Order subject to all the terms thereof, agrees to abide by the same, and on the applicant's behalf and on behalf of the applicant's successors, agents and assigns, waives all claims arising, directly or indirectly, out of, or invany manner based upon any act, order, regulation, or requirement of the Reclamation Board, the Sacramento and San Joaquin Drainage District, the local district or other maintaining agency, the Department of Water Resources, or the United States of America, the officials, agents or employees thereof, done pursuant to the terms and provisions of the above and foregoing Order, and does for the applicant, the applicant's successors, agents and assigns, agree to hold and save harmless the said Reclamation Board, the Sacramento and San Joaquin Drainage District, the local district or other maintaining agency, the Department of Water Resources, the United States of America and the officials, agents or employees thereof, from any and all claims, damages or liability due to or arising out of this application or any activity in connection therewith.

IN WITNESS	WHEREOF, the	said applicant,	or the applicant's	duly authorized age	ent, has execute	d this cer-
tificate, this	day of	***************************************	, 19	, at,		California.
		, and they				
	·····	Signa	ture			Title

Title



DEPARTMENT OF THE ARMY

SACRAMENTO DISTRICT, CORPS OF ENGINEERS.

SACRAMENTO, CALIFORNIA 95814

REPLY TO SPECO-0 (7081B)

20 November 1973

The Reclamation Board State of California 1416 - 9th Street, Room 335 Sacramento, California 95814

Gentlemen:

Reference is made to your letter dated 12 November 1973, inclosing copy of application submitted by John B. Lewis (Reclamation Board No. 7081B), for approval of plans. These plans cover landscaping on and near the American River right bank levee. The location of this proposed work is 1870 Jeffrey Lane in Section 56, T. 9N., R. 6E., M.D.B.&M., County of Sacramento.

The District Engineer has no objection to approval of this application by your Board provided approval is subject to the condition:

That the proposed landscaping shall conform to the guide for vegetation on project levess adopted by your Board 1 December 1976.

Sincerely.

B. C. McKINSKY Chief, Construction-Operations Division

Copy furnished: DWR, ATTN: John-Wright



DEPARTMENT OF WATER RESOURCES

P. O. BOX 388 SACRAMENTO 95802



The work and staff of the Reclamation Board have been transferred to the Department of Water Resources. The Reclamation Board retains its statutory functions and authorities. Policy matters should be referred directly to the Reclamation Board at 1416 - 9th Street. Room 1335, Sacramento, C.A. 95814

August 27, 1973

File No.: 3005.05.000
Application No. 7081-A

Mr. and Mrs. John B. Lewis 1870 Jeffrey Lane Carmichael, CA 95608

Dear Mr. and Mrs. Lewis:

Enclosed in duplicate is Order by The Reclamation Board, made at its meeting held August 17, 1973, in connection with your application for approval of plans.

CONDITION ONE

Under Condition One of the Board Order you are required to submit one copy of the Order, with acceptance endorsed thereon, to this office. A signed copy should be returned without delay even though you may not intend immediate completion of your project.

CONDITION THREE

Under Condition Three of the Board Order you are required to advise the Department of Water Resources before beginning the work covered by your application at least three days prior to the commencement of the work. We have enclosed for your convenience an addressed and stamped postcard.

Also enclosed is an inspector's card which is to be posted in a conspicuous place at the work site. The Department of Water Resources' Inspector will check off each item as it is completed and accepted.

Sincerely yours,

Howard J. Sullivan Assistant Secretary

Reclamation Board

HJS:

Enclosure

cc: U. S. Army Corps of Engineers

SRB-308A 12/69

F THE RECLAMATION BOARD 3005.05.000

7081-A Application No.

The application of Mr. and Mrs. John B. Lewis 1870 Jeffrey Lane Carmichael, CA 95608

lans to add a septic tank and leach lines to dwelling on the right bank of the American River. Section 56, T. 9 N., R. 6 E., M.D.B.&M., Sacramento County. (Levee Mile M.D.B.&M., Sacramento County. 0.2, Maintenance Area No. 11)

having been set for hearing on the 17th day of August, 1973 , and said application

having been heard on said day: Now THEREFORE, IT IS

ORDERED, That said application and said plans be, and the same are hereby approved, and permission to proceed with the work in accordance therewith is hereby granted, subject to the following conditions:

GENERAL CONDITIONS

ONE: That this order, with its terms, conditions, and reservations, shall be null and void and ineffective for any purpose whatsoever until applicant, or the duly authorized agent thereof, shall accept in writing and return this Order to the Reclamation Board not later than 60 days after the date the Board heard and approved said application and plans; and agrees to all the terms, conditions, and restrictions hereof, which said acceptance and agreement shall be endorsed upon a copy of this order, in the form provided therefor, which form is hereby made a part of the substance hereof;

TWO: That this approval of plans does not carry with it permission to construct any works on lands owned by the Sacramento and San Joaquin Drainage District, nor on any other lands whatsoever.

THREE: That the work hereunder shall be accomplished under the direction and supervision of the State Department of Water Resources, and applicants shall conform to all requirements of said Department; and applicant shall notify said Department of Water Resources, P.O. Box 388, Sacramento, phone 445-8458, at least three days prior to commencement of the contemplated work. 1 .

FOUR: That applicant shall pay any and all reasonable expenses which the Reclamation Board or the Department of Water Resources shall find it mecessary to incur for the purpose of assuring the board or the Department that this order is being and has been complied with by applicant and that the work is performed in conformity with the plans herein approved. ٠.

FIVE: That applicant shall at the applicant's sole cost and expense, remove, alter, relocate or reconstruct all or any part of the work herein approved immediately upon the order of the Reclamation Board so to do, and in the manner prescribed thereby, should said work or any portion thereof not conform to the provisions of this order, or should said work or any portion thereof be injurious to or damage any works necessary to any plan of flood control of the Reclamation Board or the Legislature or should it interfere with the successful execution, functioning or operation of any such plan of flood control, or should such removal, alteration, relocation or reconstruction be necessary under or in conjunction with any present or future flood control plans for the area in which the work herein approved is to be accomplished, and in case applicant delays acting upon any such order of the Reclamation Board, the Board may proceed to perform the required work and the cost thereof shall be paid by applicant.

SIX: That no landscaping shall be permitted on the levee section unless a specific application is approved by The Reclamation Board for this purpose.

SEVEN: That no construction of any nature shall be done within 30 feet of the top of the riverbank or within 10 feet of the waterward toe of the levee.

EIGHT: That the applicant is aware and understands that flows of up to 152,000 cfs may be released from Folsom Dam and may cause injury to the land and appurtenances described in this application.

NINE: That the applicant shall maintain the project works within the utilized area in the manner required and as requested by the authorized representative of the Department of Water Resources or any other agency responsible for maintenance.

STATE OF CALIFORNIA COUNTY OF SACRAMENTO Office of the Reclamation Board

I HOWARD J. SULLIVAN do hereby certify that the above and foregoing is a true and correct copy of an Order made by said Board at the above indicated meeting.

IN WITNESS WHEREOF, I have hereunto set my hand and affixed the official seal of the Reclamation Board,

24th August

HOWARD J. SULLIVAN Assistant Secretary

The undersigned and heretofore named applicant, or the applicant's duly authorized agent, hereby accepts the above and foregoing Order subject to all the terms thereof, agrees to abide by the same, and on the applicant's behalf and on behalf of the applicant's successors, agents and assigns, waives all claims arising, directly or indirectly, out of, or in any manner based upon any act, order, regulation, or requirement of the Reclamation Board, the Sacramento and San Joaquin Drainage District, the local district or other maintaining agency, the Department of Water Resources, or the United States of America, the officials, agents or employees thereof, done pursuant to the terms and provisions of the above and foregoing Order, and does for the applicant, the applicant's successors, agents and assigns, agree to hold and save harmless the said Reclamation Board, the Sacramento and San Joaquin Drainage District, the local district or other maintaining agency, the Department of Water Resources, the United States of America and the officials, agents or employees thereof, from any and all claims, damages or liability due to or arising out of this application or any activity in connection therewith.

Signature .

Title

Title

Signatu



DEPARTMENT OF THE ARMY SACRAMENTO DISTRICT: CORPS OF ENGINEERS 650 CAPITOL MALL SACRAMENTO CALIFORNIA 95814

SPK00-0 (7081A)

19 September 1972

The Reclamation Board State of California 1416 - 9th Street, Room 1335 Sacramento, California 95814

Gentlemen:

Reference is made to your letter dated 14 September 1972, requesting our comments on a proposed amendment by John B. Lewis (Reclamation Board Order No. 7081), for additional work. This amendment covers installation of a septic tank with leach lines in the north everflow area of the American River. The location of this proposed work is at levee mile 0.2, Maintenance Area No. 11, Carmichael; California, in the County of Sacramente.

The District Engineer has no objection to approval of this amendment by your Board provided approval is subject to the following conditions:

- from the project levee toe.
- b. That the leach lines from the proposed septic tanks shall be installed at least 30 feet from the project levee toe.

It is suggested that the applicant be advised that the proposed facility should be constructed and so physically situated as to meet all State and local water quality requirements.

Sincerely yours,

E. C. McKINSEY Chief, Construction-Operations Division

Copy furnished: DWR, ATTN: John Wright

RONALD REAGAN, Governor

DEPARTMENT OF WATER RESOURCES

P. O. BOX 388 SACRAMENTO 95802



7081

The work and staff of the Reclamation Board have been transferred to the Department of Water Resources. The Reclamation Board retains its statutory functions and authorities. Policy matters should be referred directly to the Reclamation Board at 1416 - 9th Street Room 1335, Socramento, CA. 95814

AUG 20 1970

File No.: 3005.05.000 Application No

Mr. John B. Lewis 451 Walhaggin Drive Sacramento, California

Dear Mr. Lewis:

Enclosed in duplicate, is Order by The Reclamation Board, in connection with your made at its meeting held August 14. 1970 application for approval of plans.

CONDITION ONE

Under Condition One of the Board Order you are required to submit one copy of the order, with acceptance endorsed thereon, to this office. A signed copy should be returned even though you may not intend immediate completion of your project without delay.

CONDITION THREE

Under Condition Three of the Board Order you are required to advise the Department of Water Resources before beginning the work covered by your application at least three days prior to the commencement of the work. We have enclosed for your convenience an addressed and stamped postcard.

Sincerely yours,

Howard J. Sullivan Assistant Secretary

Reclamation Board

HJS: dm Enclosures

cc: U. S. Army Corps of Engineers

Form SRB-308 12/69

ORDEROF THE RECLAMAT N BOARD

3005.05.000

Application No. 705

The application of John B. Levis 451 Walhaggin Drive Sacramento. Californ

for approval of plans

to construct a one-story dwelling on the right bank of American River, 1/2 mile upstream from Arden Way. Section 56, Del Paso Grant, T. 9 N., R. 6 E., N.D.B.C.A., Bacramento County. (Levee Mile O.2, Maintenance Area No. 11)

having been set for hearing on the day of August, 1970, and said application

having been heard on said day: Now THEREFORE, IT IS

ORDERED, That said application and said plans be, and the same are hereby approved, and permission to proceed with the work in accordance therewith is hereby granted, subject to the following conditions:

GENERAL CONDITIONS

ONE: That this order, with its terms, conditions, and reservations, shall be null and void and ineffective for any purpose whatsoever until applicant, or the duly authorized agent thereof, shall accept in writing and return this Order to the Reclamation Board not later than 60 days after the date the Board heard and approved said application and plans; and agrees to all the terms, conditions, and restrictions hereof, which said acceptance and agreement shall be endorsed upon a copy of this order, in the form provided therefor, which form is hereby made a part of the substance hereof;

TWO: That this approval of plans does not carry with it permission to construct any works on lands owned by the Sacramento and San Joaquin Drainage District, nor on any other lands whatsoever.

THREE: That the work hereunder shall be accomplished under the direction and supervision of the State Department of Water Resources, and applicants shall conform to all requirements of said Department; and applicant shall notify said Department of Water Resources, P.O. Box 388, Sacramento, phone 445-8458, at least three days prior to commencement of the contemplated work.

FOUR: That applicant shall pay any and all reasonable expenses which the Reclamation Board or the Department of Water Resources shall find it necessary to incur for the purpose of assuring the board or the Department that this order is being and has been complied with by applicant and that the work is performed in conformity with the plans herein approved.

FIVE: That applicant shall at the applicant's sole cost and expense, remove, alter, relocate or reconstruct all or any part of the work herein approved immediately upon the order of the Reclamation Board so to do, and in the manner prescribed thereby, should said work or any portion thereof not conform to the provisions of this order, or should said work or any portion thereof be injurious to or damage any works necessary to any plan of flood control of the Reclamation Board or the Legislature or should it interfere with the successful execution, functioning or operation of any such plan of flood control, or should such removal, alteration, relocation or reconstruction be necessary under or in conjunction with any present or future flood control plans for the area in which the work herein approved is to be accomplished, and in case applicant delays acting upon any such order of the Reclamation Board, the Board may proceed to perform the required work and the cost thereof shall be paid by applicant.

n yearth water

1902 1 354

That the applicant shall submit an applieation with proper plans indicating the location and we had a method of installing any proposed utility lines.

> SEVEN: That no landscaping shall be permitted on the leves section waless a specific application is approved by The Reclamation Board for this purpose.

> EIGHT: That no construction of any nature shall be done within 30 feet of the top of the riverbank or within 10 feet of the waterward toe of the levee.

NINE: That the applicant is aware and understands ' that flows of up to 152,000 of may be released from Folsom Dam and may cause injury to the land and appur-

That the applicant shall maintain the project works within the utilized area in the manner required and as requested by the authorized represen-"tative of the Department of Water Resources or any were the other agency responsible for maintenance, the rest was to a and graphy something contributions of the contribution of the cont

သို့ ကိုမန်းကြီး မြောင်းကို သည်။ နှင့် မော်မြောင်းကို ရောမှုနေမှာများက မြောင်းကို သို့သည်။ မေးသည်။ မေးသည် မေးသ ကြွေလည်း မြောမွေးများသောက သည်မှုနေ့ သက်သေးကို မေးသည်။ မေးသက် နေသည် သက်နော် မြောင်းကြီး သည်။ မေးသည် သည် သို့သို

all is make might in the secretary to the energial of the contraction of the contraction of the contraction of

agitembra, comparis, composite comparis me a composition for

STATE OF CALIFORNIA COUNTY OF SACRAMENTO Office of the Reclamation Board

Burner Burger Contract Contracting Contracting Con-

THE STREET

Charles and the company of the property of the control of the cont

Property to the Miles

HOWARD J. SULLIVAN do hereby certify that the above and foregoing is a true and correct copy of an Order made by said Board at the above indicated meeting.

IN WITNESS WHEREOF, I have hereunto set my hand and affixed the official seal of the Reclamation Board, **AUGUSC** day of

this

The undersigned and heretofore named applicant, or the applicant's duly authorized agent, hereby accepts the above and foregoing Order subject to all the terms thereof, agrees to abide by the same, and on the applicant's behalf and on behalf of the applicant's successors, agents and assigns, waives all claims arising, directly or indirectly, out of, or in any manner based upon any act, order, regulation, or requirement of the Reclamation Board, the Sacramento and San Joaquin Drainage District, the local district or other maintaining agency, the Department of Water Resources, or the United States of America, the officials, agents or employees thereof, done pursuant to the terms and provisions of the above and foregoing Order, and does for the applicant, the applicant's successors, agents and assigns, agree to hold and save harmless the said Reclamation Board, the Sacramento and San Joaquin Drainage District, the local district or other maintaining agency, the Department of Water Resources, the United States of America and the officials, agents or employees thereof, from any and all claims, damages or liability due to or arising out of this application or any activity in connection therewith.

IN WITNESS WHEREOF, the said applican tificate, this day of	t, or the applican	t's duly authorized a	agent, has executed this cer- California.
:::	gnature		Title



DEPARTMENT OF THE ARMY SACRAMENTO DISTRICT, CORPS OF ENGINEERS 650 CAPITOL MALL SACRAMENTO, CALIFORNIA 95814

SPKC0-0 (7081)

29 July 1970

The Reclamation Board State of California 1416 - 9th Street, Room 1335 Sacramento, California 95814

Gentlemen:

Reference is made to your letter dated 17 June 1970, inclosing copy of application submitted by John B. Lewis (Reclamation Board No. 7081), for approval of plans. These plans cover the construction of a one-story dwelling in the right bank overflow area of the American River. The location of this proposed work is about 0.05 mile downstread from Claremont Drive, Carmichael, in Saction 56, Del Paso Grant, County of Sacramento.

The District Engineer has no objection to approval of this application by your Board provided approval is subject to the following conditions:

- a. That the floor of the proposed dwelling shall be constructed to at least elevation 64.5, USGS datum, which is 2 feet above flood plane at 115,000 CFS.
- b. That no construction shall be done within 30 feet of the top of the riverbank or within 10 feet of the waterward toe of the project levee.

Sincerely yours,

O. H. HART Chief, Construction-Operations Division

Copy furnished: DWR. ATTN: John Wright

